
FY2016 Paving Plan

Jefferson County Roads and Transportation



Presented by
Tracy Pate
Interim Director/County Engineer
Jefferson County Roads and Transportation Department

At the Committee Meeting of the Jefferson County Commission October 20, 2015

FY2015 "Leftovers"

82 miles was fully completed as promised, but two projects were still underway, and a couple of roads were added "in-house":

- Camp Bessemer
 - \geq 2.7 miles
- Jefferson County Project JCP 15-02
 - **>** 24.7 miles
- ALDOT Project STPBH-3715(252)
 - > 8.1 miles of resurfacing
 - > 7.3 miles of patching and encroachment removal (not included in mileage total)



Total = **117.2** miles FY2015

FY 2016 Plan Overview

- 63.3 total miles of roadway*
 - 30.6 miles of "in-house"
 - 32.7 miles of contract work
- 22 culvert/bridge locations
 - Most of these are corrugated metal needing replacement
 - Smallest Size = 18" Single
 - Largest Sizes = 60" equivalent double
 - About a quarter mile of drain laid end to end



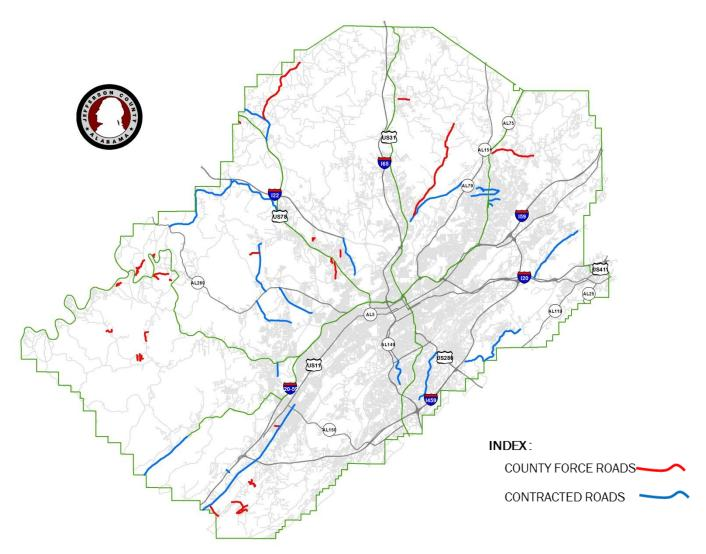
Why Less Miles than 2015?

- Some roadways will require more than just resurfacing = higher cost
- Need to catch up on other maintenance beyond paving = culverts, bridges, territory work
- Balancing available resources = delivery of commitment

*Can we get to 100 miles?

- Funding was added to the FY2016 budget to accomplish this goal
- Positions are being filled, but still hard to predict staffing levels in the next few months
- We should be able to name additional roads by spring for a summer letting
- This additional project would get us to 100 miles of paving

Paving Roads across the County.....



Culvert Replacements

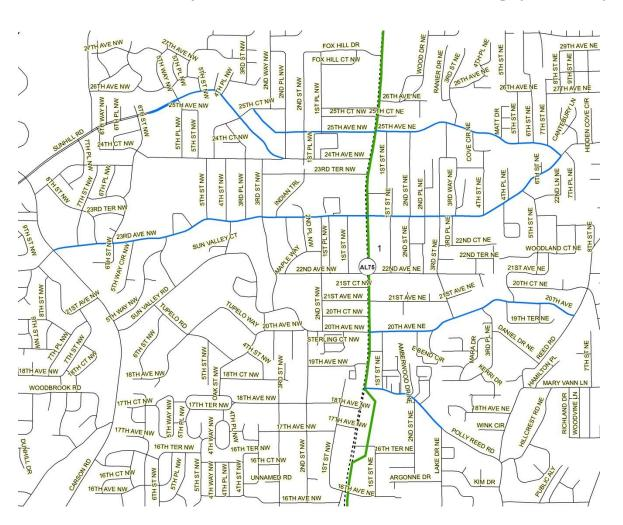
22 locations across **Jefferson County** Work will be done by Roads and **Transportation Employees**

Questions?



Center Point Plan

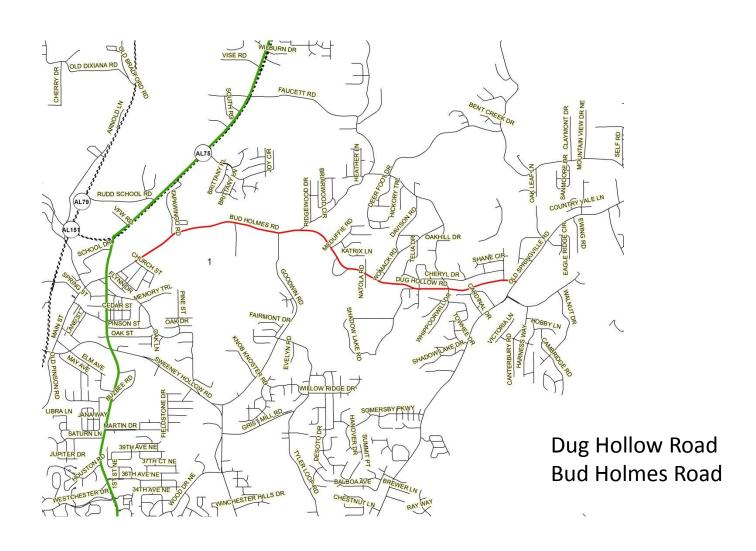
(City of Center Point funding participation)



20th Avenue NE 23rd Avenue NE/NW 24th Avenue NW 25th Avenue NE/NW Sunhill Road

Polly Reed Road

Clay/Pinson Area



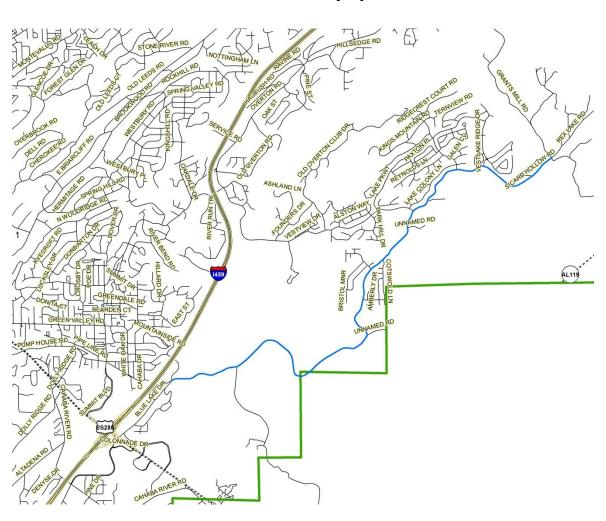
Rocky Ridge Road

City of Vestavia Hills ATRIP monies with County participation (from Lorna Road to US 280 – County percentage 1.6 Miles)

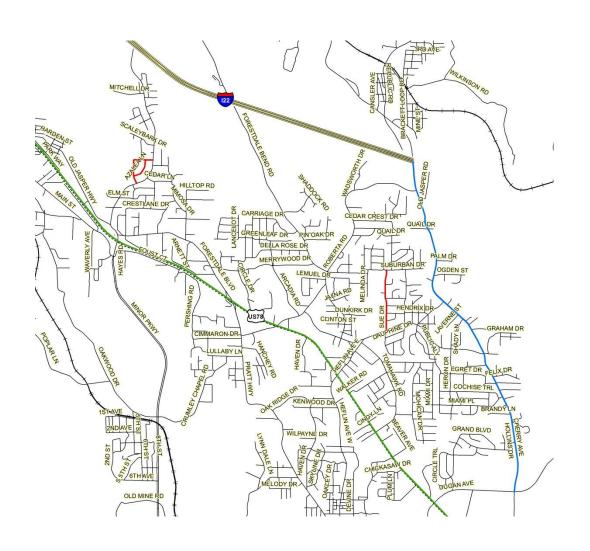


Sicard Hollow Road

3 Jurisdictions – County portion 4.4 miles



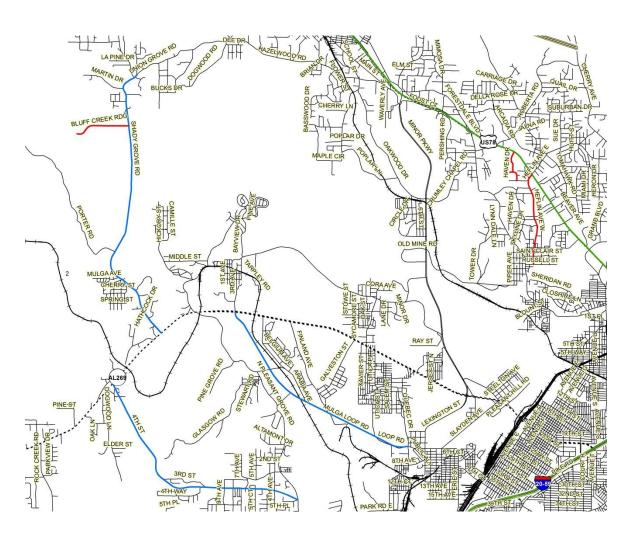
Forestdale Area



Sue Drive Azalea Lane Summit Ridge Drive

Cherry Avenue

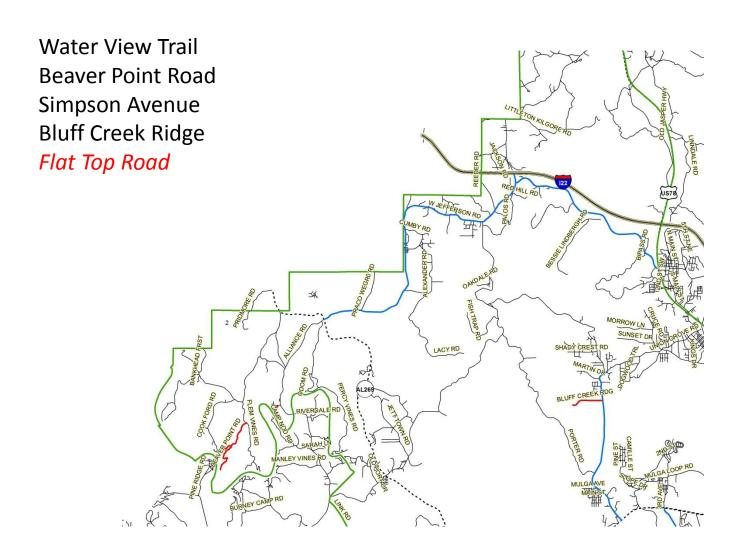
Pleasant Grove/Maytown/Mulga Area



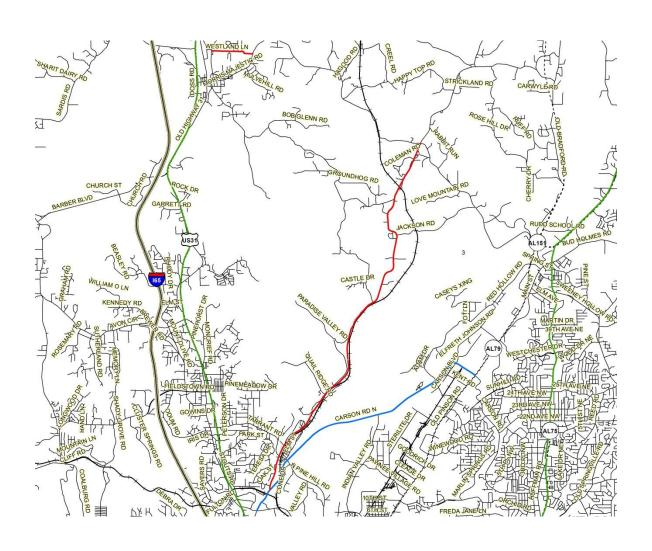
Haven Place Haven Drive North Heflin Avenue W

Shady Grove Road Pleasant Grove Rd (4th Street) New Mulga Loop Rd

West Jefferson Area



New Castle/Fultondale/Pinson Area

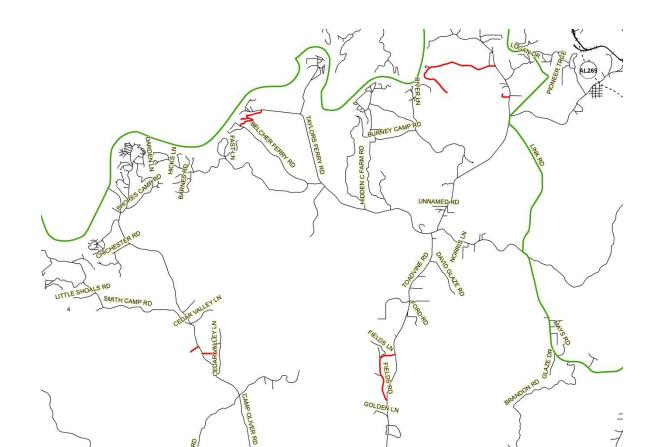


New Castle Road Westland Lane

Carson Road

Oak Grove/Toadvine Area

Manley Vines Road
Wade Road
Fields Road
Greer Drive



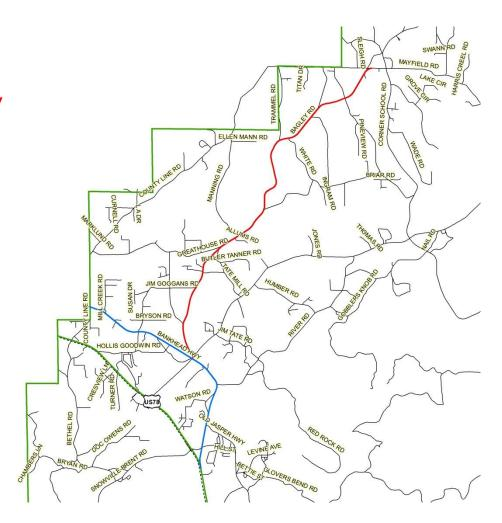
Brooklane Drive



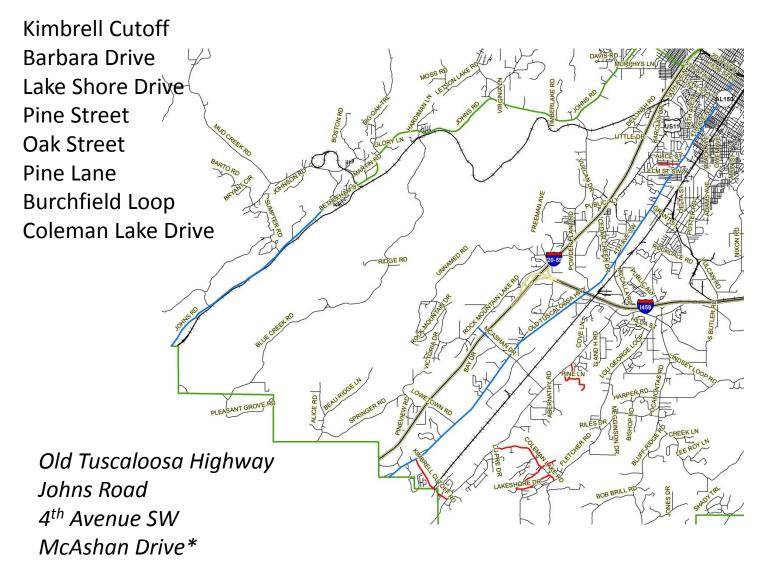
Corner/Bagley Area

John Rouse Road Bagley Road

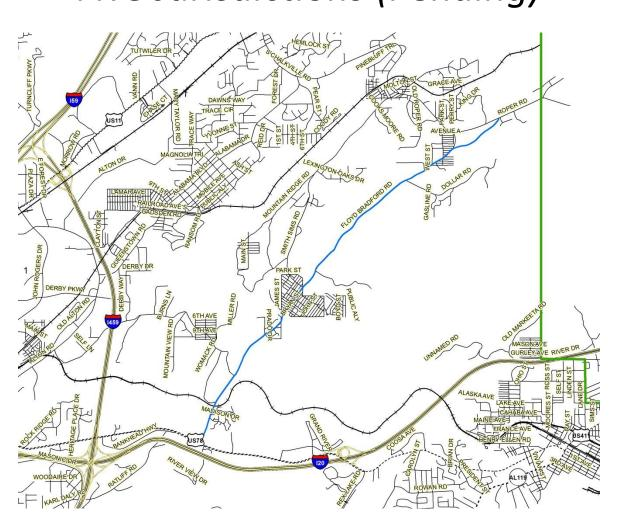
Bankhead Highway



North Johns/McCalla Area



Floyd Bradford Road* Five Jurisdictions (Pending)



Other Roads Pending

- Montevallo Road SW- have looked into innovative base repairs to reduce construction time while meeting industrial needs
- Rex Lake Road possible partnership
- *Summer 2016 Paving project with roadways TBD (additional mileage discussed earlier)

